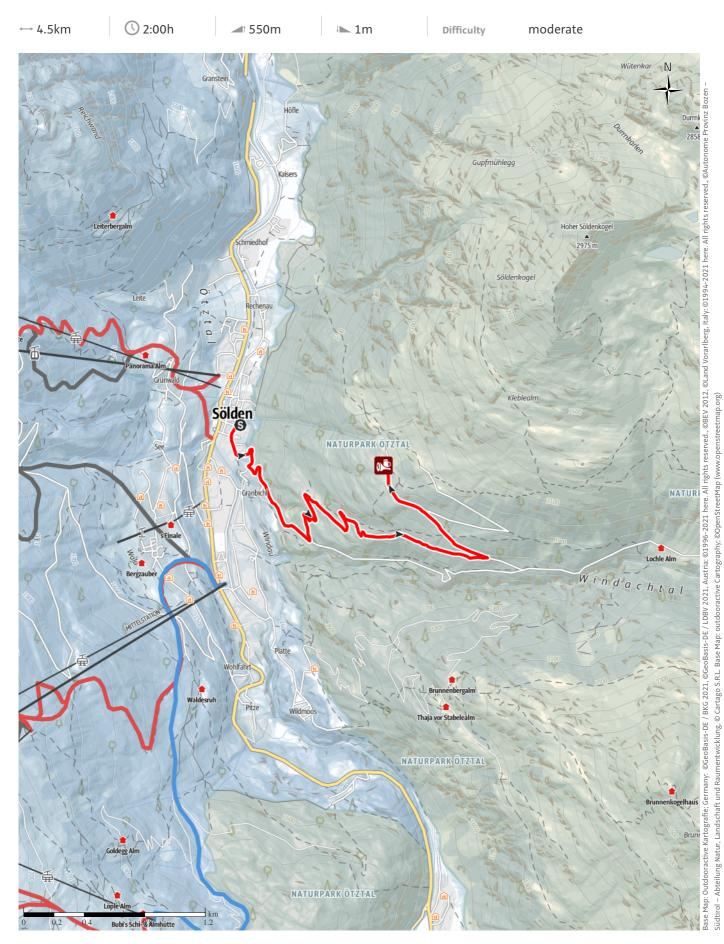


# outdooractive

## TOP Stallwiesalm - Sölden



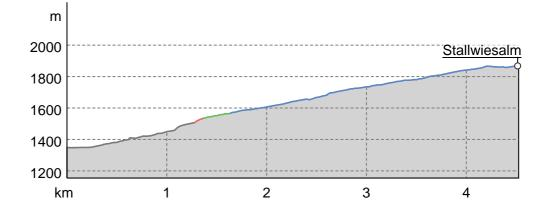
## 👫 Winter Hiking TOP Stallwiesalm - Sölden

# outdooractive

## **Road surface**

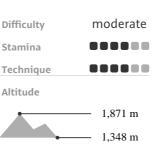
— Asphalt	1.3km
— Dirt road	2.9km
<b>—</b> Way	0.3km
<mark>—</mark> Path	0.1km

### **Elevation profile**



## route data

Winter Hiking				
Distance	$\leftrightarrow$	4.5	km	
Duration	$\bigcirc$	2:00	h	
Ascent	t	550	m	
Descent		1	m	



Best time	of year
-----------	---------

JAN	FEB	MAR
APR	MAY	JUN
JUL	AUG	SEP
OCT	NOV	DEC

Rati	ngs
Auth	ors

, at not o	
Experience	
Landscape	

## More route data

Properties Public transport friendly Scenic Insider tip One-way route Groomed snow Awards

Refreshment stops available



Family friendly



Source Ötztal Tourismus

Gemeindestraße 4 6450 Sölden Phone +43 (0)57200-200 +43 (0)57200-201 Fax info@oetztal.com https://www.oetztal.com

Freizeit Arena --> Granbichl --> Parking at the Barrier -->

#### Stallwiesalm

As one of the most rustic alpine huts in the Ötztal

valley with the additional feature of "afternoon sun",

"the Stallwies", as the Ötztal people call their hut, is a

destination for the whole year.

The Stallwiesalm is located on Sölden's quiet side, so you can fully enjoy the tour far away from any hustle and bustle.

From the Freizeit Arena Sölden, you walk along Granbichlstraße (Granbichl) to the parking lot below the barrier.

From there, follow the wide forest path along the trees to the junction towards Stallwiesalm.

When you arrived at 1,850 m at the top, the cozy terrace of the Stallwiesalm invites you to stay.

The way back via the forest path is also a great experience with the toboggan.

#### Author's recommendation



## outdooractive

The hut evenings take place TUE, WED and THU. For larger groups we recommend to make a reservation.

Hut evenings can be also organized on other days of the week.

#### Safety information

If you go in the evening to Stallwiesalm you should

bring a head torch with you. (the tour is not lightened) You can also borrow them in the hut.

Please inform yourself about the conditions and status of the respective winter hiking trail at Ötztal Tourismus.

Ötztal Tourismus T +43 (0) 57 200 200 soelden@oetztal.com

#### Equipment

Suitable equipment such as breathable and weather-

adapted outdoor clothing, ankle-high hiking boots,

wind, rain and sun protection, cap, and gloves, are

required for all walks and hikes. We also recommend to bring a first aid package, a mobile phone, a bottle with enough water and possibly a hiking map.

## **Additional information**

#### Мар

City Map Sölden **Tips, hints and links** More details about winter hiking in Ötztal: Winterwalking trials Ötzvalley

## **Turn-by-turn directions**

Starting point / trailhead Freizeit Arena or Parking at the barrier -Sölden/Granbichl Coordinates: DD: 46.969528, 11.010523 DMS: 46°58'10.3"N 11°00'37.9"E UTM: 32T 652936 5203739 w3w: ///motionless.combed.snowballs

#### Point of arrival

Freizeit Arena or Parking at the barrier -

Sölden/Granbichl

#### Turn-by-turn directions

From the Freizeit Arena Sölden, walk along

Granbichlstraße (Granbichl) to the parking lot below the barrier.

The first two turns are a bit steep, but then it gets flatter. The last climb to the hut is than again a bit steeper.

The path to the Stallwiesalm leads along a wide, groomed forest road. If there are good snow conditions, you can sometimes use the steep, narrow shortcuts through the forest. (ATTENTION – maybe icy!)

Getting back to the valley, you can either take the same way or (if there is enough snow) you are able to sledge back down.

You can rent the toboggans at the hut.

The proper preparation and conservation of the road, is in responsibility by the owner of the hut.

Tobogganing at your own risk!

## **Getting There**



This route is conveniently accessible by public transport.

#### Public transport

Enjoy a comfortable and relaxing train ride to the train station Ötztal Bahnhof. You get off the train in ÖTZTAL Bahnhof where you change to a public bus or local taxi. The current bus schedule can be found at: http://fahrplan.vvt.at

#### **Getting there**

The drive to the ÖTZTAL. Located in Tyrol, the ÖTZTAL branches off to the south as the longest side valley of the Eastern Alps. Arriving by car leads guests over the Inn Valley to the valley entrance and further along the Ötztal. In addition to the toll motorway can also be used on rural roads. With the route planner, the journey can be quickly and easily determined: To the route planner: https://www.google.at/maps

#### Parking



## outdooractive

The following parking facilities are available in Sölden:

- Parking at the barrier
- Parking lot Postplatz

All parking is free during the day.